# Traffic Sign Tracking Using Optical Flow

Fatma Tlili | Carnegie Mellon University Qatar

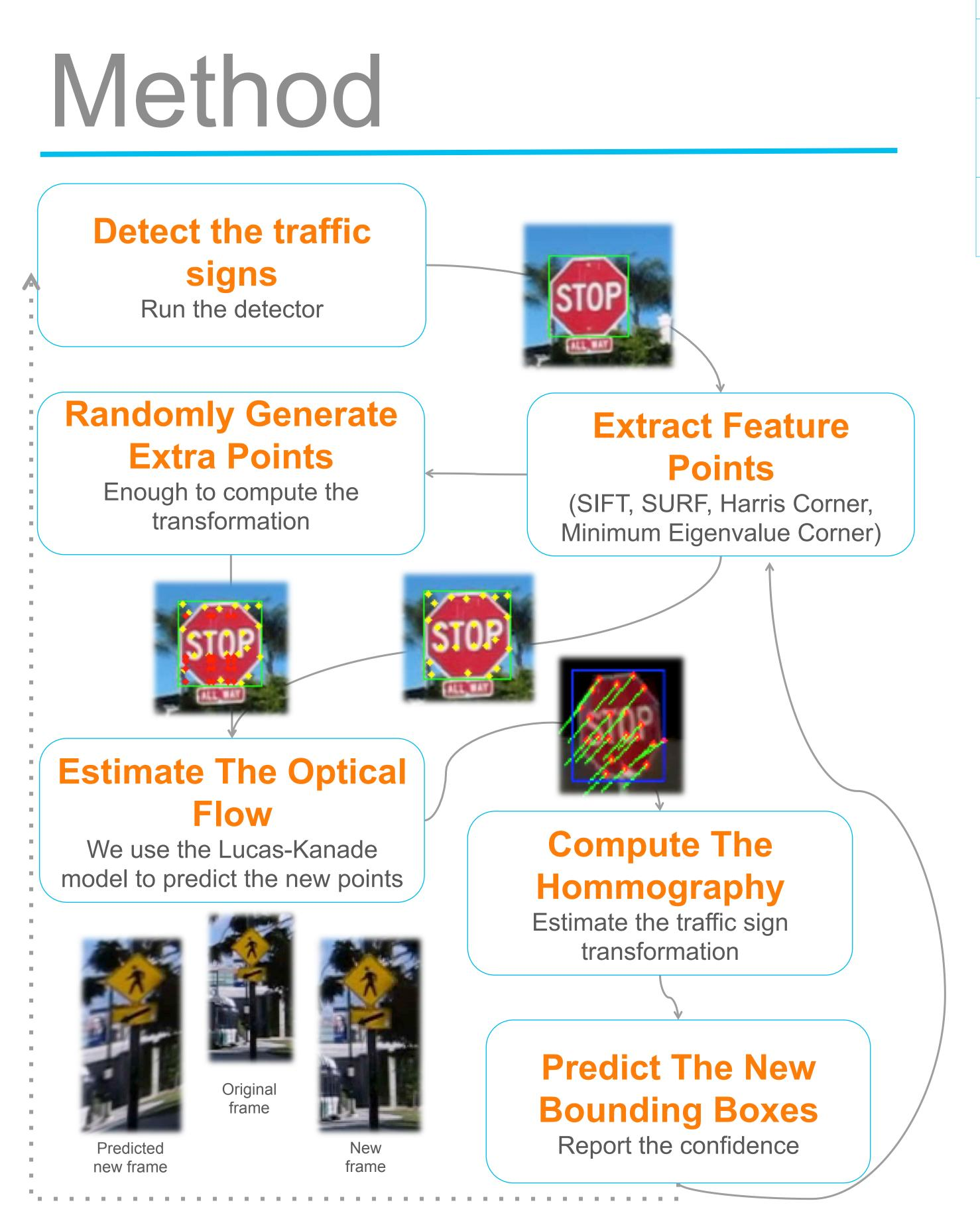
# Introduction

Traffic sign inspection and evaluation is mostly done manually by human inspectors. This process is both inefficient and costly.

To automate this process, time stamped images are collected and traffic signs are detected to be either automatically or manually evaluated.

Most current detectors are accurate but computationally expensive. Also, in a sequence of consecutive frames the detectors cannot report that the bounding boxes belong to the same traffic sign.

We provide a traffic sign tracking system that reduces the number of iterations needed by the detector by exploiting the temporal and spatial information in the consecutive images.

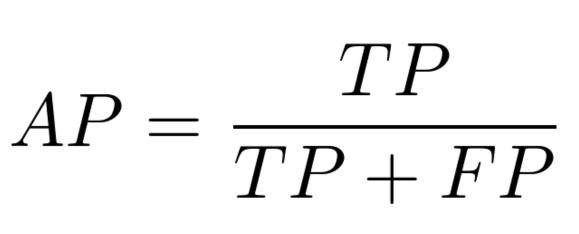


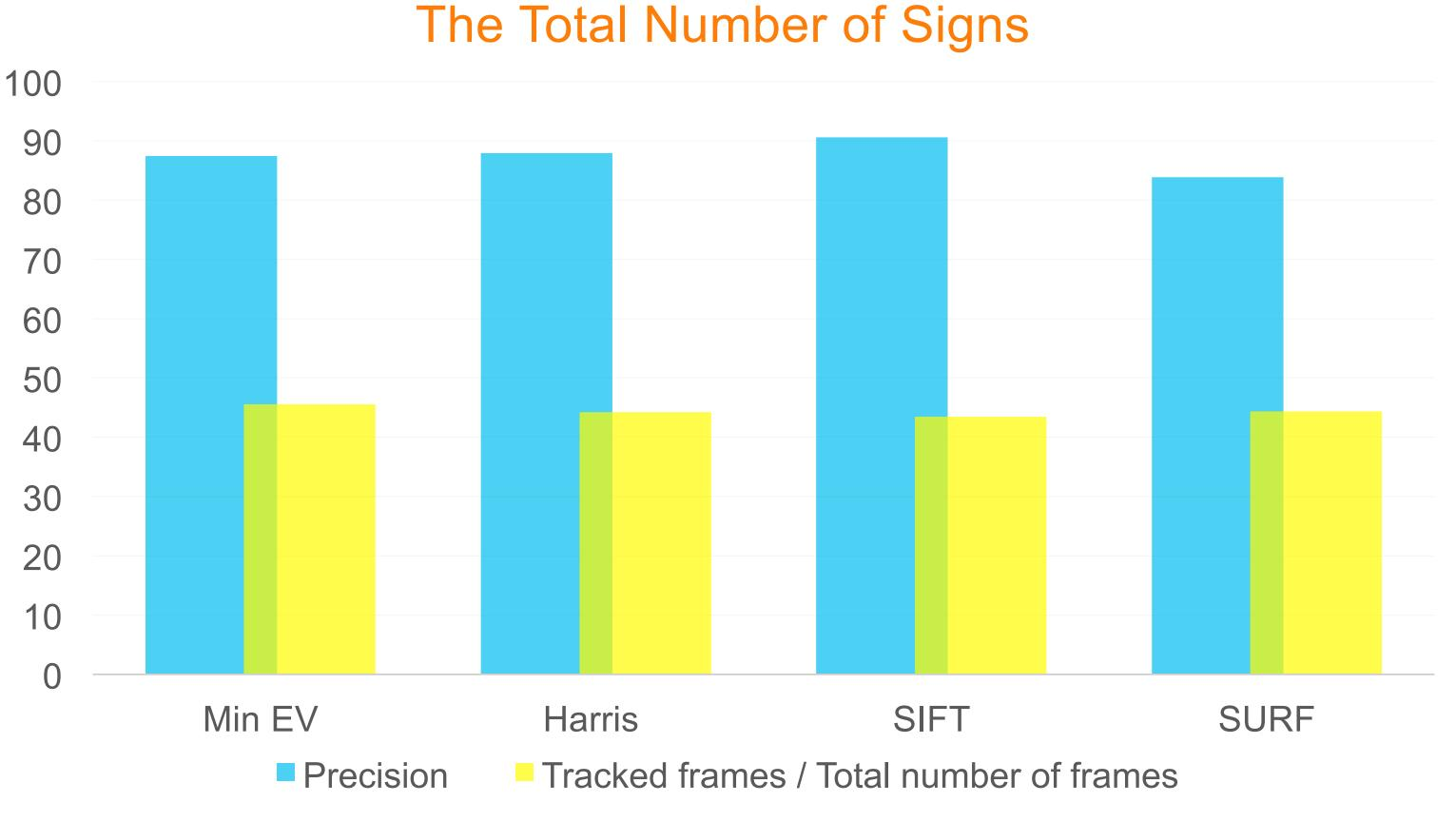
# Results

## Tracking Precision Per Video

Video	Min EV (%)	Harris (%)	SIFT (%)	SURF (%)
1	84.72	87.56	90.48	81.64
2	81.63	85.97	93.02	84.21
3	88.56	88.98	89.69	87.43
4	92.05	91.49	92.27	84.12
5	87.10	86.84	89.25	87.91
6	91.07	90.57	91.32	87.69
7	87.14	83.92	88.08	73.91

## **Precision**:





## Average Precision And Ratio Of Tracked Signs To

# Discussion

- consecutive set of frames.

### Future Work Using the tracker to Use the tracker to reduce the detector's produce training false positives examples Augment the training dataset by adding the optical flow estimation and object tracking to tracked traffic signs to the training set to reduce the false positive

• Explore the use of rates in the detecting phase thus increasing the accuracy of the system.



- Qatar.
- team for their support and guidance.



• The SIFT feature points perform best in tracking the traffic signs compared to the other features.

The Tracking system allows to omit the use of the detector in almost half of the frames which results in a more efficient traffic sign detection system.

• The Tracker uses the temporal information to recognize that the traffic sign is the same across multiple frames.

• The dataset that the tracker was tested with is the LISA dataset. The images provided in this set are at least 5 frames apart. Therefore we may assume that the tracker would have a better performance on a full

> improve the detector's performance

# Acknowledgements

This Research was part of the Robotics Institute Summer Scholar Program 2017 in Carnegie Mellon University.

This research was sponsored by Carnegie Mellon University

Thank you to my mentor Dr. Christoph Mertz and the Navlab

